September 2021





Connectivity Guide Great Oldbury

Local Attractions

There are some amazing local walking and cycling routes right on the doorstep of Great Oldbury. Spot wildlife and the areas rich industrial heritage along the Stroudwater Navigation and find out more about preserving its history, or take up the challenge of walking the Cotswold Way; a long distance walking route that runs the length of the Cotswolds AONB and passes to the east of Stonehouse.



Rodborough and Minchinhampton Commons provide popular open spaces for recreation whilst the likes of picturesque Saul Junction and Frampton hug the Gloucester & Sharpness Canal in the Severnside area.

Further afield, WWT Slimbridge, Woodchester Mansion and Painswick Rococo Garden are just some of the local attractions nearby.

Find out more:

www.visitgloucestershire.co.uk www.visitthecotswolds.org.uk www.cotswoldcanalsconnected.org

Useful Contacts

Eastington Parish Council https://eastington-pc.gov.uk/contact-us/ 01453 799616

Stonehouse Town Council www.stonehousetowncouncil.gov.uk/contact/ 01453 822070

troud District Council www.stroud.gov.uk/ 01453 222104

Gloucestershire County Council Transport www.gloucestershire.gov.uk/transport National Rail

www.nationalrail.co.uk

Thinktravel - local travel information www.thinktravel.info

Community Transport communityconnexions.org.uk/

Bus information (Stagecoach and Traveline) www.stagecoachbus.com www.traveline.info/

www.thinktravel.info/bike/bikeability-training Sustrans National Cycle Networl

https://osmaps.ordnancesurvey.co.uk/ Cycle Journey Planner

www.nhs.uk/change4life www.nhs.uk/live-well/ Parkrun - free 5km weekly run

www.parkrun.org.uk/stonehouse/

Access Bike Project www.accessbike.org info@accessbike.org The Bike Drop

www.thebikedrop.co.uk

Rail Travel



Station	Service	Frequency (Mon-Fri)	Frequency (Sun)	Train Operator
Cam and Dursley	Gloucester - Bristol	1PH (P) 1PH (OP)	<1PH	GWR
Stonehouse	Cheltenham - Swindon (& London)	1PH (P & OP)	1PH	GWR
Stroud	Cheltenham - Swindon (& London)	1PH (P & OP)	1PH	GWR
Gloucester (& Cheltenham)	Gloucester - Bristol (via Cam & Dursley)	1PH (P) 1PH (OP)	<1PH	GWR
	Cheltenham - Cardiff - - Bridgend - Maesteg	<1PH (P & OP)	(NDS)	TFW
	Cardiff - Birmingham - - Nottingham	1PH (P) <1PH (OP)	<1PH	Cross Country
Cheltenham	Scotland - Bristol - - South West	1PH (P & OP)	1PH	Cross Country

Estimated frequency of trains per hour (PH) in a single direction of travel. No changes. Peak period (P) and Off-Peak period (OP) Trains. (NDS) is no direct service The Train Operating Companies (TOC) are the or



@GWRHelp @crosscountryuk

All stations are managed by GWR. For all information about booking support at the station, call on 08001971329 or visit gwr.com/passengerassist.

Please reserve a bike space in advance of boarding a train when travelling during peak periods by contacting the relevent Train Operating Company (TOC).

For any issues onboard trains, at or nearby stations, text the British Transport Police on 61016 or call 999.

Active Travel

Cycle Routes

National Cycle Route 45 follows the A419 east to provide a traffic free

walking and cycling route to Stonehouse or west towards Whitminster and Saul on a guiet road section. You can also cycle slowly along the canal. Cycle parking is available at multiple locations in the area including Stonehouse High Street outside Co-op and adjacent to Regent Street.

Walking Routes

New and upgraded pathways link into neighbouring Oldends Industrial Estate

and connections to Stonehouse High Street. Just south of the A419 is the Stroudwater Navigation towpath that runs all the way to Stroud, linking to the Thames & Severn Canal Towpath.

Getting about: Walking and cycling distances	大	ં			
Pike Lock (Start of Stroudwater Navigation)	10 mins	3 mins			
Eastington Primary School	18 mins	5 mins			
Stonehouse Oldends Estate	26 mins	6 mins			
Stonehouse Town FC	30 mins	10 mins			
Stonehouse Town Centre	37 mins	14 mins			
Wycliffe College	40 mins	11 mins			
Maidenhill School	43 mins	18 mins			
Saul	1 hr 6 mins	18 mins			
Doverow Wood	1 hr 12 mins	28 mins			
Frampton upon Severn	1 hr 13 mins	20 mins			
Generous travel times have been calculated from the middle of the					

Great Oldbury Development. See larger map overleaf for locations

Stroud Station

Onward Travel



Bus Services and Links

Great Oldbury is connected with Gloucester, Stonehouse, Stroud and

Dursley by bus.

For more information, check out: https://www.stagecoachbus.com/promos-andoffers/west/stroud-service-changes

Service 64 offers a half hour service from Great Oldbury (service starting through the link road in Autumn 2021) to Gloucester, Stroud and Stonehouse. Running on weekdays from as early as 0600 through to return buses late into the evening, there is also a good Saturday and Sunday service. Buses stop a short walk from nearby railway stations.

Service 65 will link you to Cam and Dursley railway station for early morning trains to Bristol and pick up in the evening. This hourly service also connects you to Dursley and Stonehouse during the day, with a short walk to the main road to meet

Stagecoach have Stonehouse and Stroud Day and MegaRider tickets available which residents of Great Oldbury can purchase.

There are also some daily schools buses serving the development (Service X3 to Dursley)

Connections to Rail Stations



≥

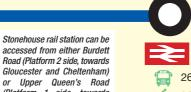
5 28 mins

Cam and Dursley

🔐 12 mins (peak times only)

Stonehouse accessed from either Burdett
Road (Platform 2 side, towards 10 mins (every 30 mins) (Platform 1 side, towards 12 mins Stroud and Swindon). There is

Gloucester Station



a stepped footbridge between

Taxi rank

Drop off area

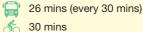
Waiting room

Car parking (spaces)

Cycle parking (spaces)

the nlatforms





Cafe/refreshments

Step free access

Ticket Office

Wi-fi/Induction loop









Onward Travel

Community Transport

Check if you are eligible to become a member of a local provider and book a

demand response service in advance to get to and from your desired destination, including local rail stations. Find out more by visiting:

Community Connexions www.communityconnexions.org.uk or calling 0345 680 5029.

Or Glos Minibus www.glosminibusscheme.co.uk or calling **01453 767771**



Local Taxis

There are multiple operators serving the local area, including the railway stations.

Here are a select few:

Apollo Taxis 01453 823 344 Stonehouse Taxis 01453 822555




For more information about the GCRP and detailed access and sustainabale travel information, contact or visit...

info@gloucestershirecommunityrail.org www.gloucestershirecommunityrail.org







Toilets



Find out more about the station and live trains on www.gwr.com

