
Cam & Dursley map.qxp_Layout 1 13/04/2023 12:30 Page 1

ES0S lingA





Access and Ative Travel Map

Cam and Dursley

Introduction

This map has been produced by Gloucestershire Community Rail Partnership (GCRP) to help people with their personal travel choices and access needs to and from railway stations.

We hope this guide can help make journeys easier for everyone whether they are visiting the area or travelling to work or school.

For more information about GCRP visit our website (or scan the QR code) or get in contact via email: info@gcrp.org.uk www.gloucestershirecommunityrail.org





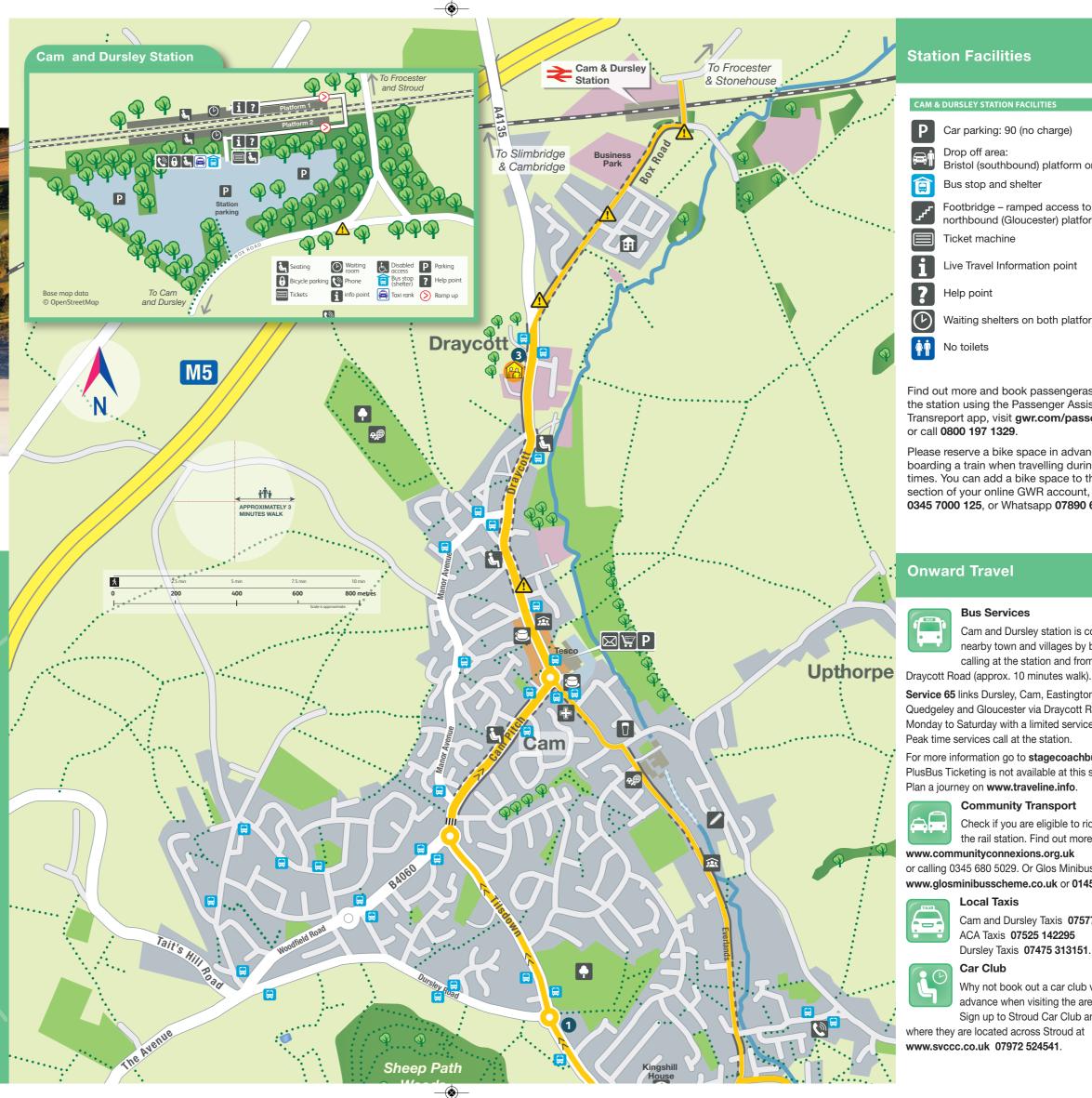
GCRP1



glos_crp

glos crp





Station Facilities



Car parking: 90 (no charge)



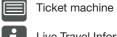
Drop off area: Bristol (southbound) platform only



Bus stop and shelter



Footbridge – ramped access to northbound (Gloucester) platform



Live Travel Information point



Help point



Waiting shelters on both platforms



No toilets

Find out more and book passengerassistance at the station using the Passenger Assistance by Transreport app, visit gwr.com/passengerassist, or call **0800 197 1329**.

Please reserve a bike space in advance of boarding a train when travelling during peak times. You can add a bike space to the booking section of your online GWR account, call 0345 7000 125, or Whatsapp 07890 608043.

Onward Travel



Bus Services

Cam and Dursley station is connected to nearby town and villages by bus services calling at the station and from stops of

Service 65 links Dursley, Cam, Eastington, Stonehouse, Quedgeley and Gloucester via Draycott Road. Runs Monday to Saturday with a limited service on Sundays. Peak time services call at the station.

For more information go to stagecoachbus.com PlusBus Ticketing is not available at this station. Plan a journey on www.traveline.info.

Community Transport

Check if you are eligible to ride to and from the rail station. Find out more by visiting

www.communityconnexions.org.uk

or calling 0345 680 5029. Or Glos Minibus on www.glosminibusscheme.co.uk or 01453 767771.



Local Taxis

Cam and Dursley Taxis 07577 753530 ACA Taxis 07525 142295 Dursley Taxis 07475 313151.



Car Club

Why not book out a car club vehicle in advance when visiting the area. Sign up to Stroud Car Club and find out

where they are located across Stroud at www.svccc.co.uk 07972 524541.

Local Support Network



Changing Places

Changing Places facilities are large accessible toilets that contain an adult size changing table and hoist. Find out more at

changing-places.org.



Safe Places

Safe Places offer support to vulnerable people while they are out and about. Look out for the logo in shop windows and find out more at **keepsafeglos.org**.



For any issues onboard trains, at or near stations, text the British Transport Police on **61016** or in an emergency call **999**.

Useful Websites

Cam Parish Council

www.camparishcouncil.gov.uk

Dursley Town Council

www.dursleytowncouncil.gov.uk

Cam and Dursley Transportation Group

www.camanddursleytransportationgroup. weebly.com

Cotswold Wa

www.cotswoldsaonb.org.uk/visiting-and-exploring/walking/cotswold-way-national-trail/www.cotswoldwayassociation.org.uk

Discover Stroud District:

www.visitstroud.org.uk

Gloucestershire Community Rail Partnership

www.gloucestershirecommunityrail.org

Slimbridge Wetland Centre

www.wwt.org.uk/wetland-centres/slimbridge

Transition Cam and Dursley

www.facebook.com/transitioncamdursley

